



ADVANCING TOWARDS PRODUCTION AT DAVYHURST Annual General Meeting – 27 November 2020

IMPORTANT NOTICE



No reliance:

This presentation is a document that has been prepared by Ora Banda Mining Limited ("Company", "OBM" or "Ora Banda") for the purpose of providing a company and technical overview to interested investors. None of the Company, nor any of its related bodies corporate, their respective directors, partners, employees or advisers or any other person ("Relevant Parties") makes any representations or warranty to, or takes responsibility for, the accuracy, reliability or completeness of the information contained in this document, to the recipient of this document ("Recipient"), and nothing contained in it is, or may be relied upon as, a promise or representation, whether as to the past or future. Recipients of the document must make their own independent investigations, consideration and evaluation. By accepting this document, the Recipient agrees that if it proceeds further with its investigations, consideration or evaluation or investing in the Company, it will make and rely solely upon its own investigations and inquiries, and not upon this document.

Limited disclosure:

The information in this presentation does not purport to be complete, nor does it contain all the information that would be required in a disclosure statement or prospectus prepared in accordance with the Corporations Act 2001 (Cth). It should be read in conjunction with the Company's other periodic and continuous disclosure announcements lodged with the Australian Securities Exchange, which are available at www.asx.com.au.

Seek your own advice:

This presentation is not a recommendation to acquire Company shares and has been prepared without taking into account the individual objectives, financial situation or needs of interested individuals. Before making an investment decision prospective investors should consider the appropriateness of the information having regard to their own objectives, financial situation and needs and seek appropriate financial, legal, taxation and other appropriate advice. Except to the extent prohibited by law, the Relevant Parties disclaim all liability that may otherwise arise due to any of this information being inaccurate or incomplete. By obtaining this document, the Recipient releases the Relevant Parties from liability to the Recipient for any loss or damage that it may suffer or incur arising directly or indirectly out of or in connection with any use of or reliance on any of this information, whether such liability arises in contract, tort (including negligence) or otherwise.

No offer to acquire Company shares:

This presentation is not, and should not be considered, an invitation to acquire Company shares or any other financial products, and neither this document nor any of its contents will form the basis of any contract or commitment. In particular, this document does not constitute any part of any offer to sell, or the solicitation of an offer to buy, any securities in the United States or to, or for the account or benefit of any 'US person' as defined in Regulation S under the U.S. Securities Act of 1993 ("Securities Act of 1993 ("Securities laws of any state or other jurisdiction of the United States, and may not be offered or sold in the United States or to any US person without being so registered or pursuant to an exemption from registration.

Forward-looking statements:

This presentation contains forward-looking statements which may be identified by words such as "believes", "estimates", "expects', "intends", "will", "would", or "should" and other similar words that involve risks and uncertainties. These statements are based on an assessment of present economic and operating conditions, and on a number of assumptions regarding future events and actions that, as at the date of this presentation, are expected to take place.

Such forward-looking statements are not guarantees of future performance and involve known and unknown risks, uncertainties, assumptions and other important factors, many of which are beyond the control of the Company, the Directors and management of the Company. These and other factors could cause actual results to differ materially from those expressed in any forward-looking statements.

The Company has no intention to update or revise forward-looking statements, or to publish prospective financial information in the future, regardless of whether new information, future events or any other factors affect the information contained in this presentation, except where required by law.

The Company cannot and does not give assurances that the results, performance or achievements expressed or implied in the forward-looking statements contained in this presentation will actually occur and investors are cautioned not to place undue reliance on these forward-looking statements.

Competent Person Statements

The information in this presentation that relates to exploration results, and the Riverina, Waihi, Golden Eagle, Sand King, Missouri and Callion Mineral Resources is based on information compiled under the supervision of Mr Andrew Czerw, an employee of Ora Banda Mining Limited, who is a Member of the Australian Institute of Mining and Metallurgy. Mr Czerw has sufficient experience which is relevant to the style of mineralisation and type of deposit under consideration and to the activity which he is undertaking to qualify as a Competent Person as defined in the 2012 Edition of the 'Australasian Code for Reporting of Exploration Results, Mineral Resources and Ore Reserves'. Mr Czerw consents to the inclusion in the report of the matters based on this information in the form and context in which it appears.

Sand King, Missouri, Riverina, Waihi, Golden Eagle, and Callion Mineral Resources are reported in accordance with the JORC Code (2012). The Company confirms that it is not aware of any new information or data that materially affects the information included in the original market announcements dated 15 December 2016 (Missouri) and 3 January 2017 (Sand King), 2 December 2019 (Riverina), 4 February 2020 (Waihi), 8 April 2020 (Golden Eagle), 15 May 2020 (Callion) and restated in market announcement 'Davyhurst Gold Project - Ore Reserve Update' dated 26 May 2020. The Company further confirms that all material assumptions and technical parameters underpinning the Mineral Resource estimates in the relevant market announcements continue to apply and have not materially changed.

Mineral Resources other than Sand King, Missouri, Riverina, Waihi, Golden Eagle and Callion, were first reported in accordance with the JORC 2004 code in Swan Gold Mining Limited Prospectus released to the market on 13 February 2013. Mineral Resources other than Sand King, Missouri Riverina, Waihi, Golden Eagle and Callion have not been updated to comply with JORC Code (2012) on the basis that the information has not materially changed since it was first reported.

The information in this presentation that relates to Ore Reserves is based on information compiled by Mr Geoff Davidson, who is an independent mining engineering consultant, and has sufficient relevant experience to advise Ora Banda Mining Limited on matters relating to mine design, mine scheduling, mining methodology and mining costs. Mr Davidson has sufficient experience which is relevant to the style of mineralisation and type of deposit under consideration and to the activity which he is undertaking to qualify as a Competent Person as defined in the 2012 Edition of the 'Australasian Code for Reporting of Exploration Results, Mineral Resources and Ore Reserves'. Mr Davidson is a Fellow member of the Australasian Institute of Mining and Metallurgy. Mr Davidson is satisfied that the information provided in this statement has been determined to a feasibility level of accuracy, based on the data provided by Ora Banda Mining Limited. Mr Davidson consents to the inclusion in the presentation of the matters based on his information in the form and context in which it appears.

INVESTMENT HIGHLIGHTS

- Positioned to be Australia's next gold producer
- Definitive Feasibility Study (DFS) ¹ confirms Davyhurst as a financially robust development project
 - Initial ~5.2 year mine life with first gold pour forecast in Q1 CY 2021
 - 81kozpa average annual gold production
 - A\$68.8M average annual free cash flow (at A\$2,550/oz gold price)
- Fully funded and debt-free
 - \$55 million equity capital raising funds capital costs and working capital
- Operations underpinned by high grade Ore Reserve
 - Mining Reserve of 6.1Mt @ 2.4 g/t for 460,000oz Au^2
- Pre-Production Construction & Mining Program on Schedule
 - Process plant remedial works program now 75% complete
 - Open pit mining underway at Riverina
 - Dewatering of Golden Eagle underground mine in progress
- Mineral Resource of 24.3Mt @ 2.8g/t for 2.2Moz Au²
 - Infill drill out has substantially increased higher confidence Indicated Resource base
 - Ongoing exploration program targeting upgrades to Resource classification
- Significant regional exploration potential in "District Scale" land holding
 - 1,350km² of highly prospective greenstone belt with ~200 strike km



Leinster

Menzies

Kalgoorlie

OBM's 1.350km²

District Scale Landholding

Perth

³ 1. Refer to ASX Announcement dated 30 June 2020

^{2.} Refer to Appendix A & B (slides 30 & 31) - Mineral Reserve and Mining Resource Statement for further details The above statement may contain rounding adjustments.

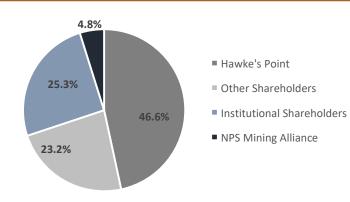
CORPORATE OVERVIEW



Ora Banda Mining (ASX:OBM)		
Share Price (26 November 2020)	A\$/share	\$0.295
Shares on issue	Μ	840.8
Options on issue	Μ	37.3
Market Capitalisation	A\$M	248.0
Cash (30 September 2020)	A\$M	53.1
Debt (30 September 2020)	A\$M	-
Enterprise Value	A\$M	194.9

Board of Directors	
Peter Mansell Non-executive Chairman	 Corporate lawyer with over 40 years' experience Currently Non-executive Chairman of Energy Resources of Australia Limited (Rio Tinto)
David Quinlivan Managing Director	 Mining engineer with significant mining and executive leadership experience Currently Non-executive Chairman of Silver Lake Resources Limited
Keith Jones Non-executive Director	 Chartered accountant with 38 years' industry experience Former Chairman of Deloitte Australia and currently Chairman of Cannings Purple
Mark Wheatley Non-executive Director	 Chemical engineer and former investment banker with +30 years in the mining industries Non-executive Director of Peninsula Energy Limited
Management	
Tony Brazier Chief Financial Officer	• Chartered accountant and senior finance professional with over 20 years' experience across a range of industries including mining & metals, oil & gas, infrastructure and manufacturing
Andrew Czerw GM Resource Development	 Highly experienced geoscience professional with over 30 years of significant senior management experience in Australia and overseas
Brendan Fyfe General Counsel	• Highly experienced legal professional with over 20 years of significant resource industry experience in Australia and overseas

Shareholders





1. KEY DFS OUTCOMES

COMPELLING FINANCIAL METRICS¹



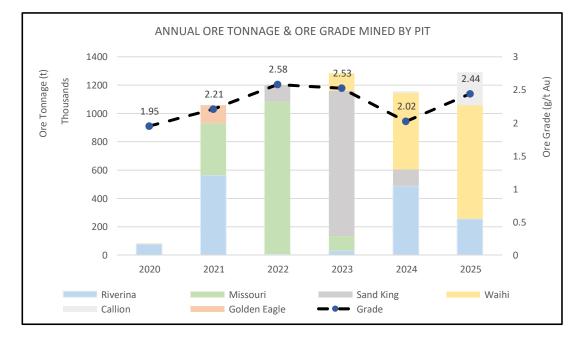
- Strong financial returns for a technically robust re-start
- First gold pour targeted for January 2021
- DFS base case of A\$2,100/oz gold price
 - Significant upside to current gold price environment
- At A\$2,550/oz Au, the Davyhurst Gold Project is forecast to deliver:
 - Post-tax free cash flow of A\$358 million
 - Average annual free cash flow of A\$68.8 million
 - Rapid payback of 7 months @ A\$2,550/oz Au
 - Post-tax NPV_{6%} of A\$291 million @ A\$2,550/oz Au
 - Post-tax IRR of 238% @ A\$2,550/oz Au
- Carried forward tax losses of A\$281 million (30 June 2020):
 - Increases free cash flow in the early years
- Total estimated capital cost of A\$45 million
 - Inclusive of pre-production mine development and contingencies

Key DFS Outcomes	Unit	Base Case	Spot Case				
Gold price	A\$/oz	2,100	2,550				
Gold produced (LOM)	Gold produced (LOM) Koz						
Gold produced (annual average – LOM)	Koz/yr	83	L				
Gold head grade (LOM, Ore Reserve)	g/t Au	2	4				
Gold recovery (LOM)	%	90	.3				
Pre-production capital cost (including contingencies)	A\$M	45	.1				
Project payback	Months	14	7				
All-in sustaining costs (AISC) (LOM)	A\$/oz	1,566 1,578					
Cash costs (C1) (LOM)	1,427						
Project free cashflow (post-tax)	A\$M	174.6	357.8				
Post-tax NPV (6% discount rate)	A\$M	137.4	290.7				
Post-tax IRR	%	109.3 237.8					
Operating Costs		LOM (A\$/t)	LOM (A\$/oz)				
Mining (including road haulage & ROM loading)		74.0	1,082				
Processing		20.1	293				
Site General & Administration		3.5	51				
Cash costs (C1)	97.6	1,427					
Royalties (at A\$2,100/oz)	3.6	53					
Sustaining capital	0.2	3					
Corporate & exploration (including tenement rents & rates)		5.8	84				
AISC	107.2	1,566					

NEAR TERM +80K0ZPA PRODUCER¹



- 81koz average annual gold production
 - Production target of 481koz over initial 5.2 year mine life
- 28 week project delivery estimated, followed by three month rampup to full production:
 - Riverina open pit mining operations ramping up first ore mined
 - Golden Eagle U/G mining operations commenced in November
 - Process plant dry commissioning to commence in Q4, 2020
 - First gold pour in Q1, 2021
 - Ramp up period of three months to full production
 - Full production scheduled from April 2020
- Multiple production sources to underpin a potential long-life mining operation at the Project
 - Six deposits contribute to the initial 5.2-year mine plan, all within 50km of Davyhurst plant
 - Potential open pit extensions and strong underground Mineral Resources of 0.5 Moz Au² (3.7 Mt @ 4.4 g/t Au) provides opportunity for mine-life extensions beyond current open pit mine designs
- Major approvals and permits obtained



Deposit	Mineral Resource ¹	Mining Reserve ¹
Riverina	3.7 Mt @ 2.7 g/t for 322 koz	1.4 Mt @ 1.8 g/t for 81 koz
Sand King	2.5 Mt @ 3.5 g/t for 286 koz	1.3 Mt @ 2.6 g/t for 110 koz
Missouri	2.1 Mt @ 3.4 g/t for 227 koz	1.5 Mt @ 2.6 g/t for 130 koz
Waihi	2.5 Mt @ 2.6 g/t for 206 koz	1.5 Mt @ 2.3 g/t for 110 koz
Callion	0.7 Mt @ 4.9 g/t for 107 koz	0.24 Mt @ 2.6 g/t for 21 koz
Golden Eagle	0.4 Mt @ 3.9 g/t for 49 koz	0.13 Mt @ 3.8 g/t for 16 koz
TOTAL	11.9 Mt @ 3.1 g/t for 1.2 Moz	6.1 Mt @ 2.4 g/t for 460 koz

^{1.} Refer to ASX Announcement dated 30 June 2020

^{7 2.} Refer to Appendix A & B (slides 30 & 31) - Mineral Reserve and Mining Resource Statement for further details The above statement may contain rounding adjustments.

EXISTING INFRASTRUCTURE HAS ENABLED RAPID RE-START

- Significant existing infrastructure has allowed near term low capex restart:
 - Refurbished 1.2Mtpa conventional process plant (replacement cost ~\$100m)
 - 172 person accommodation camp
 - Extensive haul road network & 2 airstrips
 - Administration & tech services buildings
 - Tailings storage facility
 - Core shed and workshops
 - Established bore fields (potable & process) and pipe line network
- Estimated cost (including contingencies) of A\$25.8 million to refurbish & upgrade existing process plant & infrastructure
- Remedial work programs well advanced
- Ongoing optimisation investigations and trade-off studies

1.2Mtpa Davyhurst Processing Plant







PRE-PRODUCTION CAPITAL COSTS ON BUDGET



Low Capital Intensity Return to Production

- Significant existing infrastructure has enabled a rapid and low-capex path to production
- Total estimated capital cost of A\$45 million (+/- 10% level of accuracy), inclusive of A\$2 million contingency

Processing plant (1.2Mtpa)

- Remedial work program well advanced (~80% complete)
- Optimisation initiatives identified during DFS in progress

Infrastructure (Outside Process Plant)

 Includes upgrades to site facilities such as existing TSF, new TSF cell, permanent camp facilities at Davyhurst, new camp at Riverina, communications system, process & potable water bore-fields, pipe network, road network and site buildings

Pre-production mining costs

- Open pit and underground mining operations underway
- Estimated open pit and underground pre-production mining costs of \$19 million through to first production

Pre-Production Capital Costs	DFS A\$M	31 Oct A\$M	Forecast A\$M
Processing plant – direct costs	8.7	4.2	8.7
Processing plant – indirect costs	2.6	2.2	2.6
Infrastructure (includes Tailings Storage Facility, road maintenance and site accommodation)	10.4	3.7	10.4
First fills, spare parts	2.1	-	2.1
Development capital expenditure	23.8	10.1	23.8
Pre-production mining costs	19.3	1.3	19.3
Pre-production capital cost	43.1	11.4	43.1
Contingency (processing plant & infrastructure)	2.0	-	2.0
Total pre-production capital costs	45.1	11.4	45.1

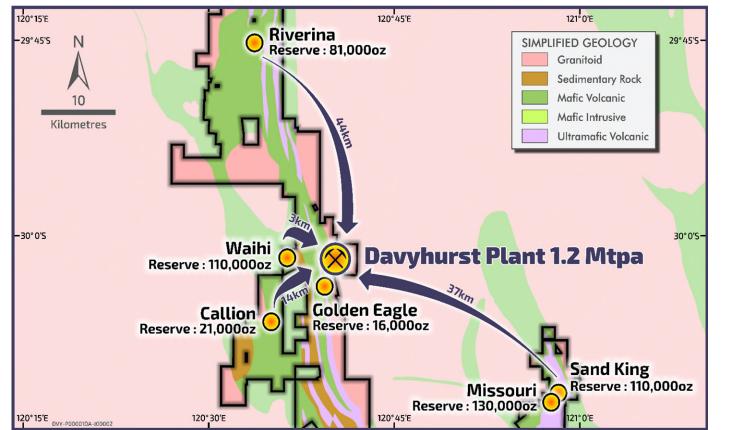


2. MINE DEVELOPMENT PROGRAM

10

SIX KEY DEPOSITS TO UNDERPIN PRODUCTION¹





1. Riverina (Open Pit & Underground) – 44km from Davyhurst

- Resource <u>3.7 Mt @ 2.7 g/t for 322 koz¹</u>
 - **Open Pit** (3.0 Mt @ 1.9 g/t for 183 koz) + **Underground** (0.7 Mt @ 5.9 g/t for 139 koz)
- Ore Reserve 1.4 Mt @ 1.8 g/t for 81 koz²
- Mineralisation remains open at depth, along strike and down plunge

2. Golden Eagle (Underground) – 2km from Davyhurst

- Resource 0.4 Mt @ 3.9 g/t for 49 koz¹
- Ore Reserve 0.1 Mt @ 3.8 g/t for 16 koz²
- Substantial development complete (mine developed to 150m vertical depth)
- Down plunge drilling confirms mineralisation is open

3. Missouri (Open Pit & Underground) - 37 km from Davyhurst

- Resource 2.1 Mt @ 3.4 g/t for 227 koz¹
- Ore Reserve 1.5 Mt @ 2.6 g/t for 130 koz¹

4. Sand King (Open Pit & Underground) - 37 km from Davyhurst

- Resource 2.5 Mt @ 3.5 g/t for 286 koz¹
- Ore Reserve 1.3 Mt @ 2.6 g/t for 110 koz¹
- Underground potential remains below pits

5. Waihi (Open Pit & Underground) - 3 km from Davyhurst

- Resource 2.5 Mt @ 2.6 g/t for 206 koz¹
 - Open Pit (2.1 Mt @ 2.4 g/t for 159 koz) + Underground (0.4 Mt @ 3.8 g/t for 47 koz)
- Ore Reserve 1.5 Mt @ 2.3 g/t for 110 koz¹
- Underground potential remains below pits

6. Callion (Open Pit & Underground) - 14 km from Davyhurst

- Resource 0.7 Mt @ 4.9 g/t for 107 koz¹
- Ore Reserve 0.2 Mt @ 2.6 g/t for 21 koz¹
- High grade underground potential

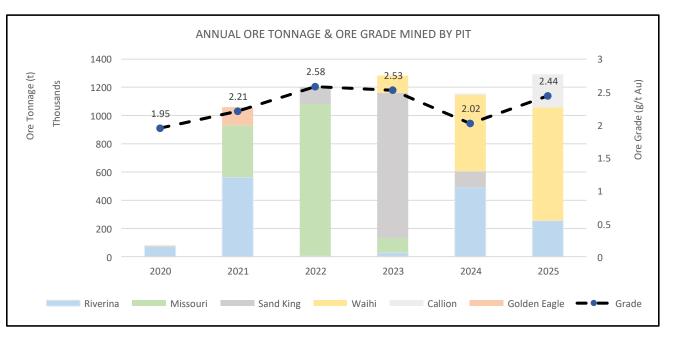
11 1. Refer to Appendix A & B (slides 30 & 31) - Mineral Reserve and Mining Resource Statement for further details. The above statement may contain rounding adjustments.

SIX KEY DEPOSITS TO UNDERPIN PRODUCTION



- DFS mine plan based on Ore Reserve of 6.1Mt @ 2.4g/t Au for 460koz Au¹
- Conventional approach to mining method and schedule
- Mining of the five open pits and one underground area will be carried out in phases to optimise cash flow over the 5+ year life of the project:
 - First phase of mining involves Riverina open pit and Golden Eagle underground.
 - Pre-production works at Riverina Stage 1 in progress (26,000 metre grade control program completed, mine offices in place, communications upgraded, mining underway, camp construction in progress).
 - Pre-production works at Golden Eagle have commenced (dewatering in progress)
 - Once the process plant is recommissioned and ramped up to full capacity, the second phase of mining will include Missouri and Sand King
 - Subsequent mining will then involve successive cutbacks at Riverina Stage 2, Waihi and Callion
- Ongoing resource definition drilling programs, focussing on infill drilling that will seek to upgrade existing resources

DFS mining schedule	Mined Ore (kt)	Processed Ore (kt)	Grade (Au g/t)	Gold Produced (koz)	AISC (A\$/oz)
First production to 30 June 2021	530	500	2.2	35	1,615
FY22	1,200	1,200	2.3	89	1,579
FY23	1,300	1,200	2.7	106	1,609
FY24	1,200	1,200	2.3	89	1,738
FY25	1,600	1,200	2.2	86	1,719
FY26	35	810	2.2	56	860
Life of Mine	6,100	6,100	2.4	460	1,566



KEY ACTIVITIES ON PATH TO PRODUCTION



Key Workstreams		Q2 CY20	Q3 CY20	Q4 CY20	Q1 CY21	Q2 CY21	Q3 CY21	Q4 CY21
DFS	Definitive Feasibility Study	Completed						
	Mining Timeline		Early Work Completed	Commence OP Mining				
	1. Riverina							
	Ore to RoM Pad			First Ore to ROM				
	Mining Timeline			Early Works				
	2. Golden Eagle							
	Ore to RoM Pad							
	Mining Timeline				Ea	rly Works		
	3. Missouri				La			
	Ore to RoM Pad							
Mine Development	Mining Timeline							
	4. Sand King							Early Works
	Ore to RoM Pad							
	Mining Timeline							
								CY22
	5. Waihi							CY22
	Ore to RoM Pad							
	Mining Timeline							CY24
	6. Callion							CY24
	Ore to RoM Pad							CY24
	Remedial Works							
Plant Re-start	Plant Commissioning & Optimisation							
	Gold Production ¹				Target			

WORK IN PROGRESS



Davyhurst Process Plant Grinding, Gravity & Leach Circuit



Davyhurst Process Plant General Site Layout

WORK IN PROGRESS – CRUSHING & SCREENING





Davyhurst Process Plant Installing Structural Steel at Product Screen Station & Carrying Out Structural Repairs to Fine Ore Bin Davyhurst Process Plant New Product Screen in Transit



WORK IN PROGRESS – POWER STATION





Davyhurst Power Station Construction of LNG Facilities Nearing Completion Davyhurst Power Station Preparation for Installation of LNG & Diesel Engines in Progress



WORK IN PROGRESS – PROCESS WATER SUPPLY



Davyhurst Process Water Supply Process Water Pipeline Firebreaks Reestablished and Area Cleaned Up Davyhurst Process Water Supply Footing for Process Water Telemetry Monitoring System Being Installed at Transfer Station

ORABANDA

MINING



WORK IN PROGRESS – RIVERINA INFRASTRUCTURE





Riverina Mine Office Existing Riverina Station Homestead Buildings Refitted for Use as Mine Offices & Pit Workshops



Riverina Camp Establishment of New Camp at Riverina Well Advanced.

WORK IN PROGRESS – RIVERINA OPEN PIT





Riverina Open Pit View of Open Pit Looking North with Mine Offices & Workshops Established in Existing Station Homestead Buildings



Riverina Open Pit

View of Open Pit Looking South with Drill Working on Pattern (Lower Right), Stripping Topsoil from Waste Dump (Mid Right) & Establishing ROM Pad (Upper Mid)

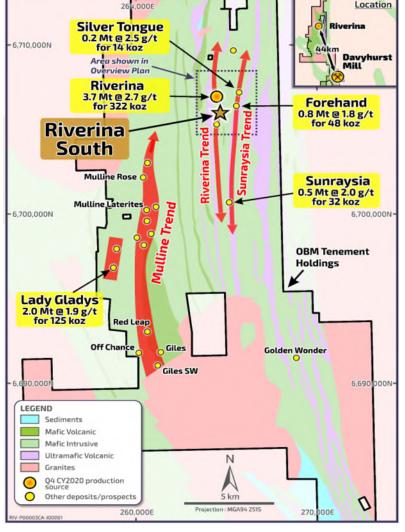


3. RESOURCE DEFINITION & EXPLORATION PROGRAMS

20





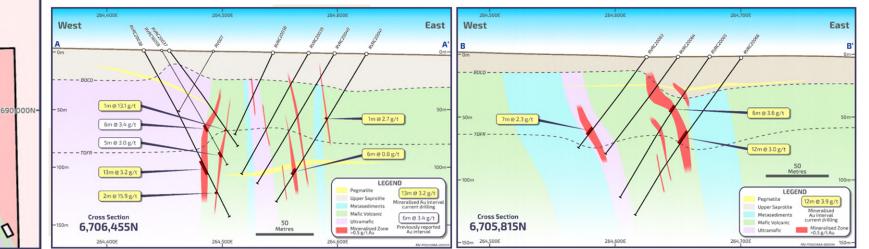


Riverina South Prospect – Adjoins Riverina Open pit

- Confirmed extension to Riverina Main Lode mineralisation, remains open along strike to the south and at depth
- Maiden resource estimate of 650kt @ 2.1 g/t for 43koz announced

Recent Exploration Results

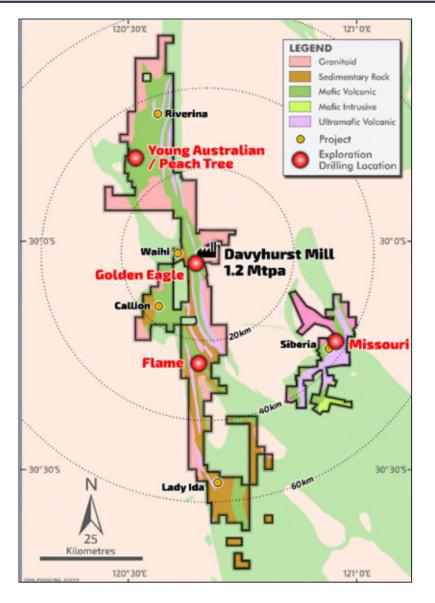
- 12.0m @ 6.4 g/t from 56m (including 7.0m @ 10.5 g/t)
- 8.0m @ 7.7 g/t from 16m (including 4.0m @ 14.5 g/t)
- 13.0m @ 4.59 g/t from 63m (Including 3.0m @ 10.1 g/t)
- 13.0m @ 3.23 g/t from 37m (Including 2.0m @ 15.8 g/t)



EXPLORATION POTENTIAL – MULTIPLE REGIONAL PROSPECTS



22



Large landholding covering 1,350km² and many kms of prospective strike

Tenement consolidation occurred in 2007, but no coherent exploration effort undertaken as yet

ORABANDA

High priority targets include well-defined but poorly-tested prospect-scale gold occurrences

Exploration drilling to recommence in 2H. Multiple (100+) drill ready regional targets identified

Recent Exploration Results¹

Young Australian

- 4.0m @ 6.18 g/t from 36.0m
- 4.0m @10.78 g/t from 44.0m
- 4.0m @3.82 g/t from 137.0m

Flame Prospect

- 2.0m @ 19.22 g/t from 58.0m
- 9.0m @ 5.53 g/t from 64.0m; including 7.0m @ 6.9g/t
- 3.0m @ 8.19 g/t from 80.0m

Golden Eagle

- 5.3m @ 3.46 g/t from 343.2m, including 2.3m @ 7.5g/t
- 2.1m @ 12.93 g/t from 350.9m
- 5.6m @ 3.18 g/t from 207.4m



APPENDICES

Mine Development

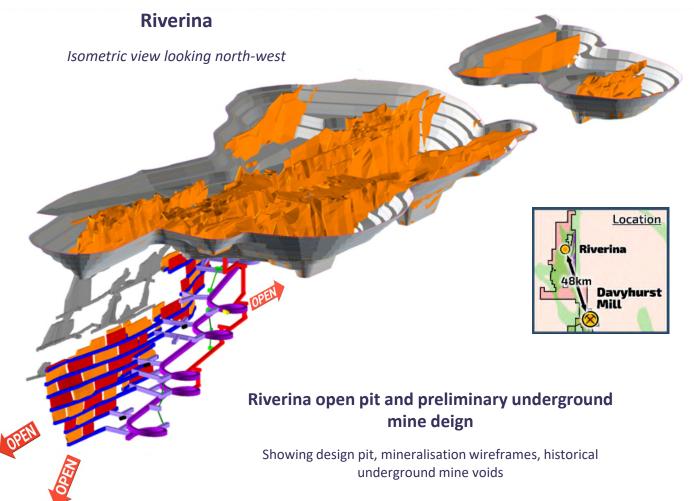
24

RIVERINA



Riverina - Open Pit & Underground

- Resource 3.7 Mt @ 2.7 g/t for 322 koz¹
 - Open Pit 3.0 Mt @ 1.9 g/t for 183 koz
 - Underground 0.7 Mt @ 5.9 g/t for 139 koz
- Ore Reserve <u>1.4 Mt @ 1.8 g/t for 81 koz²</u>
- Located 48 km from Davyhurst Process Plant
- Considerable scope to grow resource and reserve base
 - Underground mining evaluation study in progress
 - Confirmed extension to Riverina Main Lode mineralisation at Riverina South (immediately south of the current pit), remains open along strike to the south and at depth



25

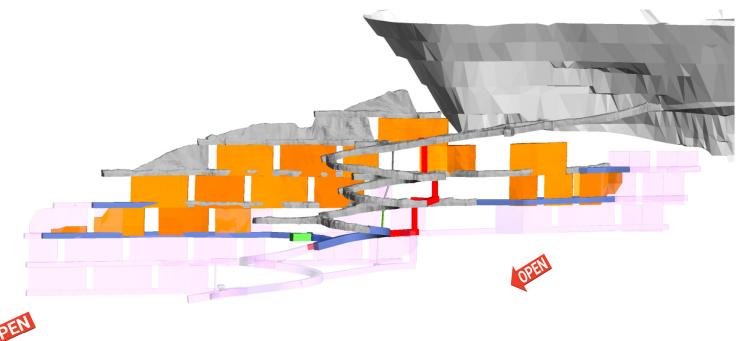
GOLDEN EAGLE



Golden Eagle - Underground

- Resource **0.4 Mt @ 3.9 g/t for 49 koz**¹
- Ore Reserve 0.1 Mt @ 3.8 g/t for 16 koz²
- Located 2 km from Davyhurst Process Plant
- Substantial development complete (mine developed to 150m vertical depth)
- Down plunge drilling confirms mineralisation is open
- Significant resource definition drilling program planned from underground locations to upgrade Inferred Resource

Golden Eagle Long Section



MISSOURI

3

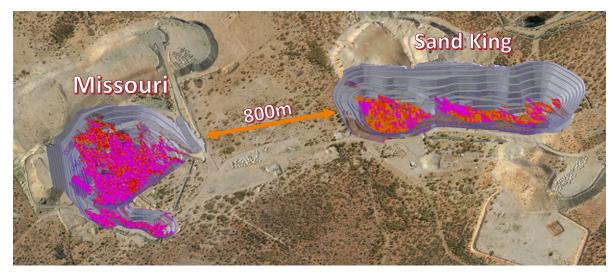
Mine Development

26

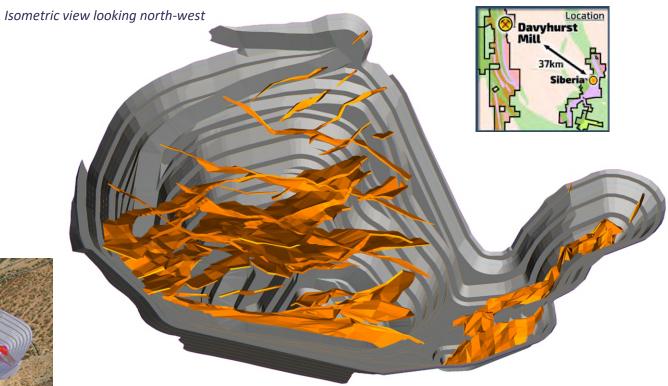


Missouri - Open Pit & Underground

- Resource 2.1 Mt @ 3.4 g/t for 227 koz¹
- Ore Reserve **1.5 Mt @ 2.6 g/t for 130 koz**²
- Located 37 km from Davyhurst Process Plant



Missouri



Missouri Mine Design

Showing pit design & mineralisation wireframes

Isometric view looking north-west

1. Refer to Appendix A & B (slides 30 & 31) - Mineral Reserve and Mining Resource Statement for further details The above statement may contain rounding adjustments.

2. Refer to ASX announcement dated 15 December 2016. For further drilling details refer to the OBM website at www.orabandamining.com.au

SAND KING

Mine Development

27




Sand King - Open Pit & Underground

- Resource **2.5 Mt @ 3.5 g/t for 286 koz**¹
- Ore Reserve **<u>1.3 Mt @ 2.6 g/t for 110 koz²</u>**
- Located 37 km from Davyhurst Process Plant
- Underground potential remains below pits




Showing pit design & mineralisation wireframes

Isometric view looking north-west







Sand King Long Section

Showing pit design resource clocks

Long Section view looking north-east

1. Refer to Appendix A & B (slides 30 & 31) - Mineral Reserve and Mining Resource Statement for further details The above statement may contain rounding adjustments.

2. Refer to ASX announcement dated 3 January 2017. For further drilling details refer to the OBM website at www.orabandamining.com.au



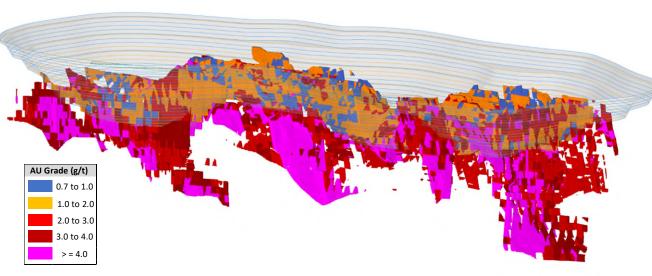
WAIHI

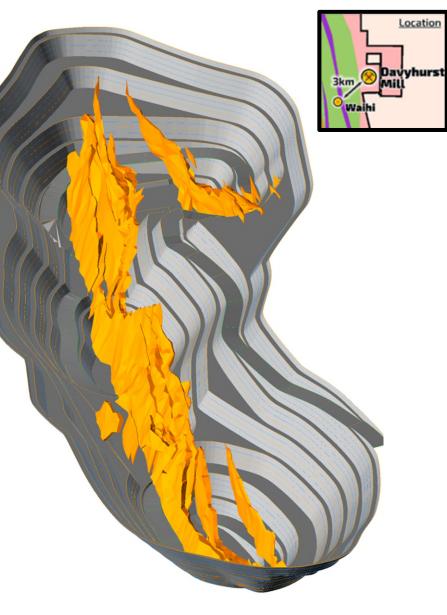


28

Waihi - Open Pit & Underground

- Resource 2.5 Mt @ 2.6 g/t for 206 koz¹
 - Open Pit 2.1 Mt @ 2.4 g/t for 159 koz
 - Underground 0.4 Mt @ 3.8 g/t for 47 koz
- Ore Reserve 1.5 Mt @ 2.3 g/t for 110 koz²
- Located 3 km from Davyhurst Process Plant •
- Underground potential remains below pits





Refer to Appendix A & B (slides 30 & 31) - Mineral Reserve and Mining Resource Statement for further details The above statement may contain rounding adjustments. 1.

CALLION

Resource

Callion - Open Pit & Underground

High grade underground potential

Ore Reserve 0.2 Mt @ 2.6 g/t for 21 koz²

Located 14 km from Davyhurst Process Plant

0.7 Mt @ 4.9 g/t for 107 koz¹

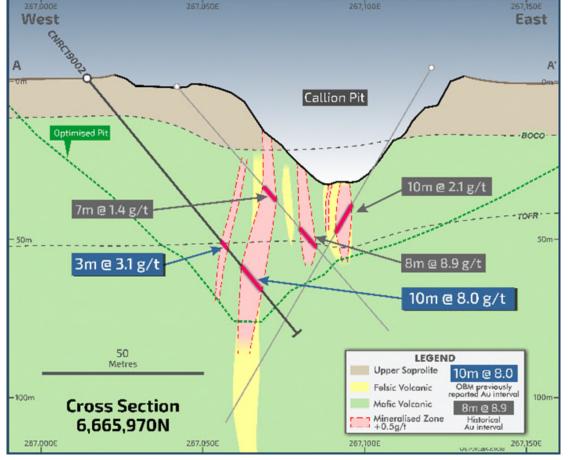


Mine Development

29

6

South North 200 Current Surface & Mined Pit Decline **Optimised** Pit Stopes Historic **Ore Drives** LEGEND **Resource Grades Au** <0.5 g/t 0.5 to 1.0 g/t 1.0 to 2.0 g/t Open Area contemplated for 2.0 to 3.0 g/t forthcoming underground 3.0 to 5.0 g/t Mineral Resource Estimate >=5.0 g/t Callion Long Section - Pit & Underground Historic Drill Hole CS6W1 **Underground Mine Produced** 10.5m @ 17.2 g/t 146 Kt @ 15.8 g/t Au for 74 Koz CAL-P00005AA-J00



1. Refer to Appendix A & B (slides 30 & 31) - Mineral Reserve and Mining Resource Statement for further details The above statement may contain rounding adjustments.

2. Refer to ASX announcement dated 30 June 2020. For further drilling details refer to the OBM website at www.orabandamining.com.au



PROJECT	PRO	VED	PROB	BABLE	TOTAL MATERIAL			
	('000t)	(g/t Au)	('000t)	(g/t Au)	('000t)	(g/t Au)	('000oz.)	
Sand King	-	-	1,300	2.6	1,300	2.6	110	
Missouri	-	-	1,500	2.6	1,500	2.6	130	
Riverina Open Pit	-	-	1,400	1.8	1,400	1.8	81	
Golden Eagle	-	-	130	3.8	130	3.8	16	
Waihi	-	-	1,500	2.3	1,500	2.3	110	
Callion	-	-	240	2.6	240	2.6	21	
TOTAL	-	-	6,100	2.4	6,100	2.4	460	

Notes

1. The table contains rounding adjustments to two significant figures and does not total exactly.

- 2. This Ore Reserve was estimated from practical mining envelopes and the application of modifying factors for mining dilution and ore loss.
- 3. For the open pit Ore Reserve dilution skins were applied to the undiluted LUC Mineral Resource estimate at zero grade. The in-pit global dilution is estimated to be 29% at Sand King, 43% at Missouri, 22% at Riverina, 13% at Waihi and 23% at Callion all of which were applied at zero grade. The lower dilution at Riverina, Waihi and Callion reflecting the softer lode boundary and allows for inherent dilution within the lode wireframe. All Inferred Mineral Resources were considered as waste at zero grade.
- 4. The Open Pit Ore Reserve was estimated using incremental cut-off grades specific to location and weathering classification. They range from 0.54 g/t to 0.69 g/t Au and are based on a price of A\$2100 per ounce and include ore transport, processing, site overheads and selling costs and allow for process recovery specific to the location and domain and which range from 85% (Sand King fresh ore) to 95%.
- 5. Approximately 100,000 t at 1.8 g/t at Riverina was downgraded from Proved to Probable due to uncertainty at the time surrounding metallurgical recovery. Subsequent test work estimated the Riverina recoveries to be 90.1%, 97.6% and 94.3% for oxide, transition and fresh, respectively.
- 6. The underground Ore Reserve was estimated from practical mining envelopes derived from expanded wireframes to allow for unplanned dilution. A miscellaneous unplanned dilution factor of 5% at zero grade was also included. The global dilution factor was estimated to be 32% with an average grade of 0.77 g/t Au.
- 7. The underground Ore Reserve was estimated using stoping cut-off of 2.7 g/t Au which allows for ore drive development, stoping and downstream costs such as ore haulage, processing, site overheads and selling costs. An incremental cut-off grade of 0.7 g/t Au was applied to ore drive development and considers downstream costs only. Cut-off grades were derived from a base price of A\$2100 per ounce and allow for an assumed process recovery of 92%. Subsequent test work estimated the Golden Eagle fresh recovery to be 90.6%

APPENDIX B – MINERAL RESOURCE TABLE



Cu-Off ('0000) (g/1 Au) ('1000) ('1	PROJECT		MEAS	SURED	INDIC	ATED	INFE	RRED	RED TOTAL MATERIAL			
LIGHTS OF ISRAEL 3.0 - - 74 4.3 180 4.2 254 4.2 34 MAKAI SHOOT 1.0 - 1.985 2.0 153 1.7 2.138 2.0 137 WAIH Underground 2.0 - - 1.88 3.7 195 4.0 383 3.8 47 Central Davyhurst Subtadi - - 1.88 3.7 195 4.0 383 3.8 47 LADY GLANY 1.0 - - 1.488 1.9 190 2.4 2.04 1.0 2.462 2.66 1.3 2.427 2.5 427 LADY GLANY 1.0 - 1.16 1.8 2.694 1.8 183 3.0 2.727 1.25 1.8 5.3 1.8 3.0 3.721 2.7 3.22 3.3 1.3 3.0 3.7 1.38 3.1 3.0 3.7 1.8 5.3 1.16 1.8	PROJECT	Cut-Off	('000t)	(g/t Au)	('000t)	(g/t Au)	('000t)	(g/t Au)	('000t)	(g/t Au)	('000oz.)	
MAKAI SHOOT 1.0 - 1.985 2.0 153 1.7 2.138 2.0 137 WAHH Undergroud 2.0 - 1.984 2.4 131 2.0 2.079 2.4 159 Central Dav/hurst Subtatal - - 4.442 2.4 805 3.3 5.247 2.5 420 LADYGLANY 1.0 - 1.458 1.9 190 2.4 2.048 1.9 125 LADYGLANY 1.0 - 1.458 2.64 1.8 183 3.0 2.93 1.9 125 LADYGLANY 0.0 1.6 1.8 2.64 1.8 183 5.3 3.721 2.7 322 Open Pit 0.5 I I 1.8 2.64 1.8 1.83 3.0 2.7 1.9 3.3 1.22 3.3 1.33 Open Pit 0.5 I I I I I I I <th< td=""><td>GOLDEN EAGLE</td><td>2.0</td><td>-</td><td>-</td><td>247</td><td>4.1</td><td>146</td><td>3.4</td><td>393</td><td>3.9</td><td>49</td></th<>	GOLDEN EAGLE	2.0	-	-	247	4.1	146	3.4	393	3.9	49	
Open Pit UKAHI 0.5 . . 1,948 2.4 131 2.9 2.079 2.4 159 WAHI Underground TOTAL - . 188 3.7 195 4.0 383 3.8 47 Contral Doxyhurst Subtotal - . 4.442 2.4 805 3.3 5,247 2.5 427 LaN GRADYS 1.0 - . 1,858 1.9 190 2.4 2,048 1.9 125 Qpen Pit 0.5 116 1.8 2,694 1.8 183 3.0 2,993 1.9 132 TOTAL 116 1.8 2,843 1.8 655 5.3 3.71 2.7 322 3.3 13 TOTAL 10 - 122 3.3 122 3.3 128 3.3 13 3.3 1.4 SUNRAYSA 1.0 - 175 2.1 318 2.0 433 2.0 <t< td=""><td>LIGHTS OF ISRAEL</td><td>3.0</td><td>-</td><td>-</td><td>74</td><td>4.3</td><td>180</td><td>4.2</td><td>254</td><td>4.2</td><td>34</td></t<>	LIGHTS OF ISRAEL	3.0	-	-	74	4.3	180	4.2	254	4.2	34	
WAIHI Underground 2.0 . . 188 3.7 195 4.0 383 3.8 47 Central Daryhurst Subtotal . . 2.136 2.5 326 3.5 2.462 2.66 266 LADY GLADY 1.0 . . 4.442 2.4 805 3.3 2.462 2.65 4.27 LADY GLADY 0pen Pit 0.5 116 1.8 2.694 1.8 183 3.0 2.993 1.9 183 RIVERINA AREA Underground 2.0 . . 226 5.7 502 6.1 . <td>MAKAI SHOOT</td> <td>1.0</td> <td>-</td> <td>-</td> <td>1,985</td> <td>2.0</td> <td>153</td> <td>1.7</td> <td>2,138</td> <td>2.0</td> <td>137</td>	MAKAI SHOOT	1.0	-	-	1,985	2.0	153	1.7	2,138	2.0	137	
TOTAL - - 2,136 2.5 326 3.5 2,462 2.6 206 Central Daryhurst Subtotal - - 4,442 2.4 805 3.3 5,247 2.5 427 LADY GLADYS 1.0 - - 1,858 1.9 1.00 2.4 2,048 1.9 128 Open Pit 0.5 116 1.8 2,694 1.8 183 3.0 2,993 1.9 183 RIVERINA AREA Underground 2.0 - - 226 5.7 502 6.13 728 5.9 139 Open Pit 0.5 - - 226 5.7 502 6.13 728 1.8 30 RIVERINASOUTH 0.5 - - 386 1.7 436 1.9 822 1.8 48 SIURAVSIA 1.0 - - 175 2.1 131 274 2.3 573 173 <	Open Pit	0.5	-	-	1,948	2.4	131	2.9	2,079	2.4	159	
Central Davyhurst Subtotal - - 4,442 2.4 805 3.3 5,247 2.5 427 LADYGLADYS 1.0 - - 1,88 1.9 100 2.4 2,048 1.9 125 MORDINA AREA Underground 2.0 - - 226 5.7 502 6.1 728 5.9 139 Open PIL 0.5 1.16 1.8 2,443 1.8 665 5.3 3,721 2.7 322 Open PIL 0.5 - - 122 3.3 122 3.3 13 FOREHAND 1.0 - - 386 1.7 436 1.9 2.20 1.4 43 SILVER TONGUE 1.0 - - 175 2.1 318 2.0 433 2.5 14 SIMMARNASIA 1.0 - - 1,252 3.4 128 3.3 1,380 3.4 150 <td< td=""><td>WAIHI Underground</td><td>2.0</td><td>-</td><td>-</td><td>188</td><td>3.7</td><td>195</td><td>4.0</td><td>383</td><td>3.8</td><td>47</td></td<>	WAIHI Underground	2.0	-	-	188	3.7	195	4.0	383	3.8	47	
LADY GLADYS 1.0 · · 1,858 1.9 190 2.4 2,048 1.9 125 MOPEN IL 0.5 116 1.8 2,694 1.8 183 3.0 2,993 1.9 183 RIVERINA AREA Underground 2.0 · - 226 5.7 502 6.1 778 5.9 139 Open Pit 0.5 · · - 223 1.8 523 1.8 30 Open Pit 0.5 · · - 386 1.7 436 1.9 822 1.8 48 SULVER TORGUE 1.0 · · 175 2.1 318 2.0 493 2.0 32 SUNRAYONUE 1.0 · · 1,752 2.1 318 2.0 433 3.7 698 3.8 1,136 3.7 136 SAND KING Underground 0.5 · · 1,460	TOTAL		-	-	2,136	2.5	326	3.5	2,462	2.6	206	
Open Pit 0.5 116 1.8 2,694 1.8 183 3.0 2,993 1.9 183 RIVERINAAREA Underground 2.0 - - 226 5.7 502 6.1 728 5.9 139 TOTAL 116 1.8 2,843 1.8 685 5.3 3,721 2.7 222 Open Pit 0.5 - - 386 1.7 436 1.9 823 1.8 30 FOREHAND 1.0 - - 386 1.7 436 1.9 822 1.8 48 SILVER TONGUE 1.0 - - 175 2.1 318 2.0 433 2.0 32 583 Riverina-Mulline Subtotal 1.16 1.8 5494 1.9 2.293 3.0 7,903 2.3 583 SND KING Underground 0.5 - 1,460 3.4 177 3.5 1,477 3.4	Central Davyhurst Subtotal		-	-	4,442	2.4	805	3.3	5,247	2.5	427	
RIVERINA AREA Underground TOTAL 2.0 - - 226 5.7 502 6.1 728 5.9 139 Open Pit NUERINA SOUTH Underground TOTAL 116 1.8 2,843 1.8 685 5.3 3,721 2.7 322 RIVERINA SOUTH Underground TOTAL 0.5 - - 122 3.3 112 3.3 123 3.3 13 FOREHAND 1.0 - - 155 2.7 19 1.3 174 2.0 3.0 7,903 2.3 523 1.4 48 SILVER TONGUE 1.0 - - 1,75 2.1 3.18 2.0 433 3.3 1,380 3.4 150 SAND KING Underground 0.5 - - 1,460 3.4 128 3.3 1,380 3.4 150 SAND KING Underground 0.5 - - 1,640 3.4 1275 3.4 622	LADY GLADYS	1.0	-	-	1,858	1.9	190	2.4	2,048	1.9	125	
TOTAL 116 1.8 2,843 1.8 685 5.3 3,721 2.7 322 Open Pit 0.5 - - 122 3.3 1.8 523 1.8 30 RIVERINASOUTH Underground 2.0 - - 122 3.3 122 3.3 13 FOREHAND 1.0 - - 386 1.7 436 1.9 822 1.8 48 SILVERTONGUE 1.0 - - 175 2.1 318 2.0 493 2.0 32 Riverina-Mulline Subtotal 106 - 1,252 3.4 128 3.3 1,380 3.4 150 SAND KING Underground 0.5 - 1,252 3.4 128 3.3 1,380 3.4 150 MISSOURI Underground 0.5 - 1,269 3.5 826 3.7 2,516 3.5 2,86 MISSOURI Un	Open Pit	0.5	116	1.8	2,694	1.8	183	3.0	2,993	1.9	183	
Open Pit RIVERINA SOUTH 0.5 Image: source of the source o	RIVERINA AREA Underground	2.0	-	-	226	5.7	502	6.1	728	5.9	139	
RIVERINA SOUTH Underground TOTAL 2.0 1.22 3.3 1.22 3.3 1.3 FOREHAND 1.0 - - 386 1.7 486 1.9 822 1.8 48 SILVER TONGUE 1.0 - - 1155 2.7 19 1.3 174 2.5 14 SUNRAYSIA 1.0 - - 175 2.1 318 2.0 493 2.0 32 Riverina-Mulline Subtotal 1.0 - 1.252 3.4 1.28 3.3 1,380 3.4 150 SAND KING Underground 0.5 - 1.438 3.7 168 3.8 1,136 3.7 136 SAND KING Underground 0.5 - 1.460 3.4 177 3.5 1,477 3.4 160 MISSOURI Underground 0.5 - 1,824 3.4 2.75 3.4 2.099 3.4 <td< td=""><td>TOTAL</td><td></td><td>116</td><td>1.8</td><td>2,843</td><td>1.8</td><td>685</td><td>5.3</td><td>3,721</td><td>2.7</td><td>322</td></td<>	TOTAL		116	1.8	2,843	1.8	685	5.3	3,721	2.7	322	
TOTAL Image: constraint of the state of the	Open Pit	0.5					523	1.8	523	1.8	30	
FOREHAND 1.0 - - 386 1.7 436 1.9 822 1.8 48 SILVERTONGUE 1.0 - - 155 2.7 19 1.3 174 2.5 14 SUNRAYSIA 1.0 - - 175 2.1 318 2.0 493 2.0 32 Riverina-Mulline Subtotal 1.16 1.8 5,494 1.9 2,293 3.0 7,903 2.3 583 SUNRAYSIA 0.5 - - 438 3.7 698 3.8 1,136 3.7 136 SAND KING Underground 0.5 - - 1,690 3.5 826 3.7 2,516 3.5 2866 MISSOURI Underground 0.5 - - 1,460 3.4 173 3.4 2,099 3.4 227 PALMERSTON/CAMPERDOWN 1.0 - - 118 2.3 174 2.4 292 </td <td>RIVERINA SOUTH Underground</td> <td>2.0</td> <td></td> <td></td> <td></td> <td></td> <td>122</td> <td>3.3</td> <td>122</td> <td>3.3</td> <td>13</td>	RIVERINA SOUTH Underground	2.0					122	3.3	122	3.3	13	
SILVER TONGUE 1.0 - - 155 2.7 19 1.3 174 2.5 14 SUNRAYSIA 1.0 - - 175 2.1 318 2.0 493 2.0 32 Riverina-Mulline Subtotal 1.0 - - 1,252 3.4 1.2 3.3 1,380 3.4 150 SAND KING Underground 0.5 - 4.38 3.7 698 3.8 1,136 3.7 136 SAND KING Underground 0.5 - 1,690 3.5 826 3.7 2,516 3.5 286 Open Pit - - 1,600 3.4 177 3.5 1,477 3.4 160 MISSOURI Underground 0.5 - - 3.64 3.4 275 3.4 2.099 3.4 227 PALMERSTON / CAMPERDOWN 1.0 - - 118 2.3 174 2.4 292	TOTAL						645	2.1	645	2.1	43	
SUNRAYSIA 1.0 - - 175 2.1 318 2.0 493 2.0 32 Riverina-Mulline Subtotal 116 1.8 5,494 1.9 2,293 3.0 7,903 2.3 583 Open Pit - - 1,252 3.4 128 3.3 1,380 3.4 150 SAND KING Underground 0.5 - - 438 3.7 698 3.8 1,136 3.7 136 Open Pit - - 1,460 3.4 17 3.5 1,477 3.4 160 MISSOURI Underground 0.5 - - 1,824 3.4 258 3.4 622 3.4 227 PALMERSTON / CAMPREDOWN 1.0 - - 118 2.3 174 2.4 292 2.4 23 BLACK RABBIT 1.0 - - 18 2.5 1.6 2.5 3.0 3.5 30 </td <td>FOREHAND</td> <td>1.0</td> <td>-</td> <td>-</td> <td>386</td> <td>1.7</td> <td>436</td> <td>1.9</td> <td>822</td> <td>1.8</td> <td>48</td>	FOREHAND	1.0	-	-	386	1.7	436	1.9	822	1.8	48	
Riverina-Mulline Subtotal 116 1.8 5,494 1.9 2,293 3.0 7,903 2.3 583 Open Pit SAND KING Underground 0.5 - - 1,252 3.4 128 3.3 1,380 3.4 150 SAND KING Underground 0.5 - - 438 3.7 698 3.8 1,136 3.7 136 Open Pit MISSOURI One Pit - - 1,600 3.4 17 3.5 1,477 3.4 160 MISSOURI Underground 0.5 - - 364 3.4 258 3.4 622 3.4 68 MISSOURI Underground 0.5 - - 118 2.3 174 2.4 292 2.4 23 BEWICK MOREING 1.0 - - - 434 3.5 434 3.5 49 THIEL WELL - - 241 3.7 28 1.6	SILVER TONGUE	1.0	-	-	155	2.7	19	1.3	174	2.5	14	
Open Pit - - 1,252 3.4 128 3.3 1,380 3.4 150 SAND KING Underground 0.5 - - 438 3.7 698 3.8 1,136 3.7 136 TOTAL 2.0 - - 1,690 3.5 826 3.7 2,516 3.5 286 Open Pit - - 1,460 3.4 17 3.5 1,477 3.4 160 MISSOURI Underground 0.5 - - 1,824 3.4 258 3.4 622 3.4 68 TOTAL 2.0 - - 1,824 3.4 275 3.4 2,099 3.4 227 PALMERSTON / CAMPERDOWN 1.0 - - 118 2.3 174 2.4 292 2.4 23 BEWICK MOREING 1.0 - - - 434 3.5 434 3.5 434 3.5	SUNRAYSIA	1.0	-	-	175	2.1	318	2.0	493	2.0	32	
SAND KING Underground TOTAL 0.5 - - 438 3.7 698 3.8 1,136 3.7 136 Open Pit MISSOURI 0.0 - - 1,690 3.5 826 3.7 2,516 3.5 286 MISSOURI Underground TOTAL 0.5 - - 364 3.4 17 3.5 1,477 3.4 160 MISSOURI Underground TOTAL 2.0 - - 364 3.4 258 3.4 622 3.4 68 MISSOURI Underground TOTAL 2.0 - - 1,824 3.4 275 3.4 6,22 3.4 209 3.4 227 PALMERSTON / CAMPERDOWN 1.0 - - 1,824 3.4 2,75 3.4 2,099 3.4 227 BEWICK MOREING 1.0 - - - 434 3.5 434 3.5 439 THIEL WELL 1.0 -	Riverina-Mulline Subtotal		116	1.8	5,494	1.9	2,293	3.0	7,903	2.3	583	
TOTAL 2.0 - - 1,690 3.5 826 3.7 2,516 3.5 286 Open Pit - - 1,460 3.4 17 3.5 1,477 3.4 160 MISSOURI Underground 0.5 - - 364 3.4 258 3.4 622 3.4 68 PALMERSTON / CAMPERDOWN 1.0 - - 118 2.3 174 2.4 292 2.4 23 BEWICK MOREING 1.0 - - 118 2.3 174 2.4 292 2.4 23 BEWICK MAREING 1.0 - - 18 6.0 18 6.0 33 THIEL WELL - - - 18 6.0 18 6.0 35 30 Callion Underground 2.0 - 255 6.0 156 5.5 411 5.8 77 TOTAL - <td< td=""><td>Open Pit</td><td></td><td>-</td><td>-</td><td>1,252</td><td>3.4</td><td>128</td><td>3.3</td><td>1,380</td><td>3.4</td><td>150</td></td<>	Open Pit		-	-	1,252	3.4	128	3.3	1,380	3.4	150	
Open Pit . . 1,460 3.4 17 3.5 1,477 3.4 160 MISSOURI Underground 0.5 . . 364 3.4 258 3.4 622 3.4 68 MISSOURI Underground 0.5 . . 1,824 3.4 258 3.4 622 3.4 68 PALMERSTON / CAMPERDOWN 1.0 . . 118 2.3 174 2.4 292 2.4 23 BEWICK MOREING 1.0 .	SAND KING Underground	0.5	-	-	438	3.7	698	3.8	1,136	3.7	136	
MISSOURI Underground TOTAL 0.5 - - 364 3.4 258 3.4 622 3.4 68 PALMERSTON / CAMPERDOWN 1.0 - - 1,824 3.4 275 3.4 2,099 3.4 227 PALMERSTON / CAMPERDOWN 1.0 - - 118 2.3 174 2.4 292 2.4 23 BEW/CK MOREING 1.0 - - - 50 2.3 50 2.3 4 BLACK RABBIT 1.0 - - - 434 3.5 434 3.5 49 THIEL WELL - - - 1.8 6.0 18 6.0 3 Siberia Subtotal - - 255 6.0 156 5.5 411 5.8 77 Callion Underground 2.0 - - 496 4.9 184 4.9 680 4.9 107 FEDERAL FLAG	TOTAL	2.0	-	-	1,690	3.5	826	3.7	2,516	3.5	286	
MISSOURI Underground TOTAL 0.5 - - 364 3.4 258 3.4 622 3.4 68 PALMERSTON / CAMPERDOWN 1.0 - - 1,824 3.4 275 3.4 2,099 3.4 227 PALMERSTON / CAMPERDOWN 1.0 - - 118 2.3 174 2.4 292 2.4 23 BEW/CK MOREING 1.0 - - - 50 2.3 50 2.3 4 BLACK RABBIT 1.0 - - - 434 3.5 434 3.5 49 THIEL WELL - - - 1.8 6.0 18 6.0 3 Siberia Subtotal - - 255 6.0 156 5.5 411 5.8 77 Callion Underground 2.0 - - 496 4.9 184 4.9 680 4.9 107 FEDERAL FLAG	Open Pit		-		1,460	3.4	17	3.5	1,477	3.4	160	
TOTAL 2.0 - 1.824 3.4 2.75 3.4 2.099 3.4 227 PALMERSTON / CAMPERDOWN 1.0 - - 118 2.3 174 2.4 292 2.4 23 BEWICK MOREING 1.0 - - . . 50 2.3 50 2.3 4 BLACK RABBIT 1.0 - - . . 434 3.5 434 3.5 49 THIEL WELL - - . . 434 3.5 5,409 3.4 592 Siberia Subtotal - - 3,632 3.4 1,777 3.5 5,409 3.4 592 Callion Underground 0.5 - . 225 6.0 156 5.5 411 5.8 77 Callion Subtotal - - 496 4.9 184 4.9 680 4.9 107 FEDERAL FLAG 1.0 </td <td>MISSOURI Underground</td> <td>0.5</td> <td>-</td> <td></td> <td>364</td> <td>3.4</td> <td>258</td> <td>3.4</td> <td>622</td> <td>3.4</td> <td>68</td>	MISSOURI Underground	0.5	-		364	3.4	258	3.4	622	3.4	68	
PALMERSTON / CAMPERDOWN 1.0 - - 118 2.3 174 2.4 292 2.4 23 BEWICK MOREING 1.0 - - - 50 2.3 50 2.3 4 BLACK RABBIT 1.0 - - - 434 3.5 434 3.5 49 THIEL WELL - - - 18 6.0 18 6.0 3 Siberia Subtotal - - 3,632 3.4 1,777 3.5 5,409 3.4 592 Open Pit 0.5 - - 241 3.7 28 1.6 269 3.5 30 Callion Underground 2.0 - - 496 4.9 184 4.9 680 4.9 107 Callion Subtotal - - 496 4.9 184 4.9 680 4.9 107 FEDERAL FLAG 1.0 - 199	-	2.0	-		1,824	3.4	275	3.4	2,099	3.4	227	
BEWICK MOREING 1.0 - - - 50 2.3 50 2.3 4 BLACK RABBIT 1.0 - - - 434 3.5 434 3.5 49 THIEL WELL - - - 18 6.0 18 6.0 3 Siberia Subtotal - - 3,632 3.4 1,777 3.5 5,409 3.4 592 Open Pit 0.5 - - 241 3.7 28 1.6 269 3.5 30 Callion Underground 2.0 - - 255 6.0 156 5.5 411 5.8 77 Callion Subtotal - - 496 4.9 184 4.9 680 4.9 107 FEDERAL FLAG 1.0 32 2 112 1.8 238 2.5 382 2.3 28 SALMON GUMS 1.0 - - 199 </td <td>PALMERSTON / CAMPERDOWN</td> <td>1.0</td> <td>-</td> <td>-</td> <td></td> <td>2.3</td> <td>174</td> <td>2.4</td> <td></td> <td>2.4</td> <td>23</td>	PALMERSTON / CAMPERDOWN	1.0	-	-		2.3	174	2.4		2.4	23	
THEL WELL - - - 18 6.0 18 6.0 3 Siberia Subtotal - - 3,632 3.4 1,777 3.5 5,409 3.4 592 Open Pit Callion 0.5 - - 241 3.7 28 1.6 269 3.5 30 TOTAL - - 255 6.0 156 5.5 411 5.8 77 Callion Subtotal - - 496 4.9 184 4.9 680 4.9 107 FEDERAL FLAG 1.0 32 2 112 1.8 238 2.5 382 2.3 28 SALMON GUMS 1.0 - - 199 2.8 108 2.9 307 2.8 28 WALHALLA 1.0 - - 199 2.8 108 2.9 307 2.8 28 WALHALLA 1.0 - 94 2.4	BEWICK MOREING	1.0	-		-	-	50	2.3	50		4	
Siberia Subtotal - - 3,632 3.4 1,777 3.5 5,409 3.4 592 Open Pit Callion 0.5 - - 241 3.7 28 1.6 269 3.5 30 TOTAL - - 255 6.0 156 5.5 411 5.8 77 TOTAL - - 496 4.9 184 4.9 680 4.9 107 Callion Subtotal - - 496 4.9 184 4.9 680 4.9 107 FEDERAL FLAG 1.0 32 2 112 1.8 238 2.5 382 2.3 28 SALMON GUMS 1.0 - - 199 2.8 108 2.9 307 2.8 28 WALHALLA 1.0 - - 94 2.4 13 3.0 107 2.5 9 MT BANJO 1.0 - -	BLACK RABBIT	1.0	-	-	-	-	434	3.5	434	3.5	49	
Open Pit Callion 0.5 - - 241 3.7 28 1.6 269 3.5 30 Callion Underground TOTAL 2.0 - - 255 6.0 156 5.5 411 5.8 77 Callion Subtotal - - 496 4.9 184 4.9 680 4.9 107 Callion Subtotal - - 496 4.9 184 4.9 680 4.9 107 FEDERAL FLAG 1.0 32 2 112 1.8 238 2.5 382 2.3 28 SALMON GUMS 1.0 - - 199 2.8 108 2.9 307 2.8 28 WALHALLA 1.0 - - 94 2.4 13 3.0 107 2.5 9 MT BANJO 1.0 - - 109 2.3 126 1.4 235 1.8 14 M	THIEL WELL		-		-		18	6.0	18	6.0	3	
Open Pit Callion 0.5 - - 241 3.7 28 1.6 269 3.5 30 Callion Underground TOTAL 2.0 - - 255 6.0 156 5.5 411 5.8 77 Callion Subtotal - - 496 4.9 184 4.9 680 4.9 107 Callion Subtotal - - 496 4.9 184 4.9 680 4.9 107 FEDERAL FLAG 1.0 32 2 112 1.8 238 2.5 382 2.3 28 SALMON GUMS 1.0 - - 199 2.8 108 2.9 307 2.8 28 WALHALLA 1.0 - - 94 2.4 13 3.0 107 2.5 9 MT BANJO 1.0 - - 109 2.3 126 1.4 235 1.8 14 M	Siberia Subtotal		-	-	3.632	3.4	1.777	3.5	5,409	3.4	592	
Callion Underground TOTAL 2.0 - - 255 6.0 156 5.5 411 5.8 77 Callion TOTAL - 496 4.9 184 4.9 680 4.9 107 Callion Subtotal - - 496 4.9 184 4.9 680 4.9 107 FEDERAL FLAG 1.0 32 2 112 1.8 238 2.5 382 2.3 28 SALMON GUMS 1.0 - - 199 2.8 108 2.9 307 2.8 28 WALHALLA 1.0 - - 94 2.4 13 3.0 107 2.5 9 MALHALLA NORTH 1.0 - - 94 2.4 13 3.0 107 2.5 9 MACEDON 1.0 - - 109 2.3 126 1.4 235 1.8 11 Walhalla Su		0.5	-	-	-					3.5		
TOTAL - 496 4.9 184 4.9 680 4.9 107 Callion Subtotal - - 496 4.9 184 4.9 680 4.9 107 FEDERAL FLAG 1.0 32 2 112 1.8 238 2.5 382 2.3 28 SALMON GUMS 1.0 - - 199 2.8 108 2.9 307 2.8 28 WALHALLA 1.0 - - 944 2.4 13 3.0 107 2.5 9 MATBANJO 1.0 - - 94 2.4 13 3.0 107 2.5 9 MT BANJO 1.0 - - 109 2.3 126 1.4 235 1.8 14 MACEDON 1.0 - - 109 2.3 126 1.4 235 1.8 11 Walhalla Subtotal 32 2.0 <th< td=""><td></td><td></td><td>-</td><td>-</td><td></td><td></td><td></td><td></td><td></td><td></td><td></td></th<>			-	-								
FEDERAL FLAG 1.0 32 2 112 1.8 238 2.5 382 2.3 28 SALMON GUMS 1.0 - - 199 2.8 108 2.9 307 2.8 28 WALHALLA 1.0 - - 448 1.8 216 1.4 664 1.7 36 WALHALLA NORTH 1.0 - - 94 2.4 13 3.0 107 2.5 9 MT BANJO 1.0 - - 109 2.3 126 1.4 235 1.8 14 MACEDON 1.0 - - - 186 1.8 186 1.8 11 Walhalla Subtotal 32 2.0 962 2.1 887 2.0 1,881 2.1 125 IGUANA 1.0 - - 690 2.1 2,032 2.0 2,722 2.0 175 LIZARD 1.0	-		-	-	496	4.9	184	4.9	680	4.9	107	
SALMON GUMS 1.0 - - 199 2.8 108 2.9 307 2.8 28 WALHALLA 1.0 - - 448 1.8 216 1.4 664 1.7 36 WALHALLA NORTH 1.0 - - 94 2.4 13 3.0 107 2.5 9 MT BANJO 1.0 - - 109 2.3 126 1.4 235 1.8 14 MACEDON 1.0 - - 109 2.3 126 1.4 235 1.8 14 MACEDON 1.0 - - - 186 1.8 186 1.8 11 Walhalla Subtotal - 32 2.0 962 2.1 887 2.0 1,881 2.1 125 IGUANA 1.0 - - 690 2.1 2,032 2.0 2,722 2.0 175 LIZARD 1.	Callion Subtotal		-	-	496	4.9	184	4.9	680	4.9	107	
WALHALLA 1.0 - - 448 1.8 216 1.4 664 1.7 36 WALHALLA NORTH 1.0 - - 94 2.4 13 3.0 107 2.5 9 MT BANJO 1.0 - - 109 2.3 126 1.4 235 1.8 14 MACEDON 1.0 - - - 186 1.8 186 1.8 11 Walhalla Subtotal 32 2.0 962 2.1 887 2.0 1,881 2.1 125 IGUANA 1.0 - - 690 2.1 2,032 2.0 2,722 2.0 175 LIZARD 1.0 106 4 75 3.7 13 2.8 194 3.8 24	FEDERAL FLAG	1.0	32	2	112	1.8	238	2.5	382	2.3	28	
WALHALLA NORTH 1.0 - - 94 2.4 13 3.0 107 2.5 9 MT BANJO 1.0 - - 109 2.3 126 1.4 235 1.8 14 MACEDON 1.0 - - - 186 1.8 186 1.8 11 Walhalla Subtotal 32 2.0 962 2.1 887 2.0 1,881 2.1 125 IGUANA 1.0 - - 690 2.1 2,032 2.0 2,722 2.0 175 LIZARD 1.0 106 4 75 3.7 13 2.8 194 3.8 24	SALMON GUMS	1.0	-		199	2.8	108	2.9	307	2.8	28	
MT BANJO 1.0 - 109 2.3 126 1.4 235 1.8 14 MACEDON 1.0 - - 126 1.8 186 1.8 11 Walhalla Subtotal 32 2.0 962 2.1 887 2.0 1,881 2.1 125 IGUANA 1.0 - - 690 2.1 2,032 2.0 2,722 2.0 175 LIZARD 1.0 106 4 75 3.7 13 2.8 194 3.8 24	WALHALLA	1.0	-	-	448	1.8	216	1.4	664	1.7	36	
MACEDON 1.0 - - - 186 1.8 186 1.8 11 Walhalla Subtotal 32 2.0 962 2.1 887 2.0 1,881 2.1 125 IGUANA 1.0 - - 690 2.1 2,032 2.0 2,722 2.0 175 LIZARD 1.0 106 4 75 3.7 13 2.8 194 3.8 24	WALHALLA NORTH	1.0	-	-	94	2.4	13	3.0	107	2.5	9	
Walhalla Subtotal 32 2.0 962 2.1 887 2.0 1,881 2.1 125 IGUANA 1.0 - - 690 2.1 2,032 2.0 2,722 2.0 175 LIZARD 1.0 106 4 75 3.7 13 2.8 194 3.8 24	MT BANJO	1.0	-	-	109	2.3	126	1.4	235	1.8	14	
IGUANA 1.0 - 690 2.1 2,032 2.0 2,722 2.0 175 LIZARD 1.0 106 4 75 3.7 13 2.8 194 3.8 24	MACEDON	1.0	-	-	-	-	186	1.8	186	1.8	11	
IGUANA 1.0 - 690 2.1 2,032 2.0 2,722 2.0 175 LIZARD 1.0 106 4 75 3.7 13 2.8 194 3.8 24	Walhalla Subtotal		32	2.0	962	2.1	887	2.0	1,881	2.1	125	
		1.0	-	-	690	2.1	2,032	2.0	2,722	2.0	175	
106 40 765 22 2045 20 2016 21 100	LIZARD	1.0	106	4	75	3.7	13	2.8	194	3.8	24	
Lauyida Subtotai 100 4.0 705 2.3 2,045 2.0 2,910 2.1 199	Lady Ida Subtotal		106	4.0	765	2.3	2,045	2.0	2,916	2.1	199	
Davyhurst Total 300 2.7 15,800 2.5 8,000 2.8 24,000 2.6 2,030											2 030	

PROJECT		MEASURED		INDICATED		INFERRED		TOTAL MATERIAL		
	Cut-Off	('000t)	(g/t Au)	('000t)	(g/t Au)	('000t)	(g/t Au)	('000t)	(g/t Au)	('000oz.)
BALDOCK	-	-	-	136	18.6	0	0.0	136	18.6	81
METEOR	-	-	-	-	-	143	9.3	143	9.3	43
WHINNEN	-	-	-	-	-	39	13.3	39	13.3	17
Mount Ida Total		-	-	140	18.6	180	10.2	320	13.8	140
Combined Total	ļ	300	2.7	15,900	2.6	8,200	3.0	24,300	2.8	2,170

Notes:

- The Missouri, Sand King, Riverina, Waihi, Callion & Golden Eagle Mineral Resources have been updated in accordance with all relevant aspects of the JORC code 2012, and initially released to the market on 15 December 2016 & 26 May 2020 (Missouri), 3 January 2017 & 26 May 2020 (Sand King), 2 December 2019 & 26 May 2020 (Riverina), 4 February 2020 (Waihi), 15 May 2020 & 29 June 2020 (Callion) & 8 April 2020 (Golden Eagle).
- 2. All Mineral Resources listed above, with the exception of the Missouri, Sand King, Riverina, Waihi, Callion & Golden Eagle Mineral Resources, were prepared previously and first disclosed under the JORC Code 2004 (refer Swan Gold Mining Limited Prospectus released to the market on 13 February 2013). These Mineral Resources have not been updated in accordance with JORC Code 2012 on the basis that the information has not materially changed since it was first reported.
- 3. The Riverina, Waihi, Sand King, Missouri and Callion Open Pit Mineral Resource Estimates are reported within a A\$2,400/oz pit shell above 0.5g/t. The Riverina, Waihi, Sand King, Missouri, Callion and Golden Eagle Underground Mineral Resource Estimates are reported from material outside a A\$2,400 pit shell and above 2.0 g/t.
- 4. The values in the above table have been rounded.

ORABANDA MINING

David Quinlivan

Managing Director Email: <u>admin@orabandamining.com.au</u> Phone: +61 8 6365 4548